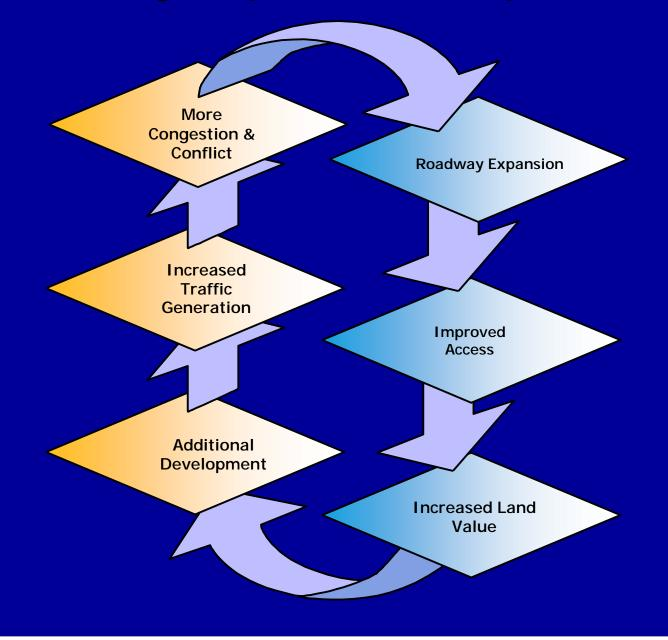


The Highway/Land-Use "Dynamic"



Land Use / Transportation Connection

- n Transportation is a <u>huge influencer</u> of land use
 n Land use affects use and function of transportation
 Therefore:
- n Transportation planning should be actively used to achieve land use objectives
- n Land use policy must anticipate its impact on the transportation system

Who is Involved?

Corridor Community Representatives

Non-Governmental Orgeneratives

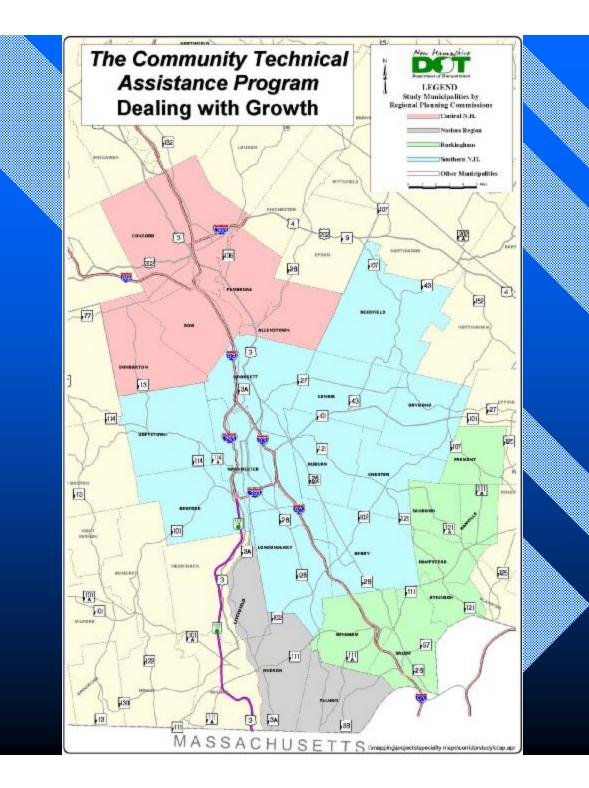
Agency Representatives

Guiding Principles

- n Not driven by a few experts n Raises the base level of knowledge of all participants
- n Support building of positive relationships between the wide range of participants
- n Supports and meets the needs of local communities

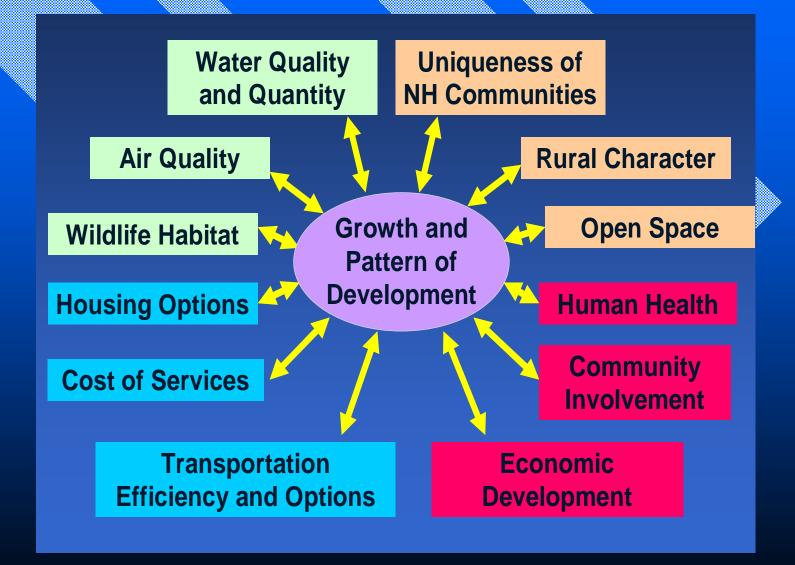
Begin with the Vision

n Twenty Years from now...if there is sustained growth...How do you want this region and your community to look, to feel, to have as a home?



CTAP will serve a region of 26 cities and towns

Why CTAP?



CTAP Purpose

n Manage Growth n Maintain Our Communities



What is CTAP?

CTAP Goals

Community Infrastructure

Environmental Quality/Open Space

Community Vitality and Character

Economic Vitality

Year 1 Programs

Education/Training

- Annual CTAP Conference
- Communications Plan
- Conservation Commission Institute
- Regional Workshops for Communities

Direct Technical Assistance

- Local Discretionary Grant (\$15K)
- Open Space Planning Assistance
- Grant Writing Assistance

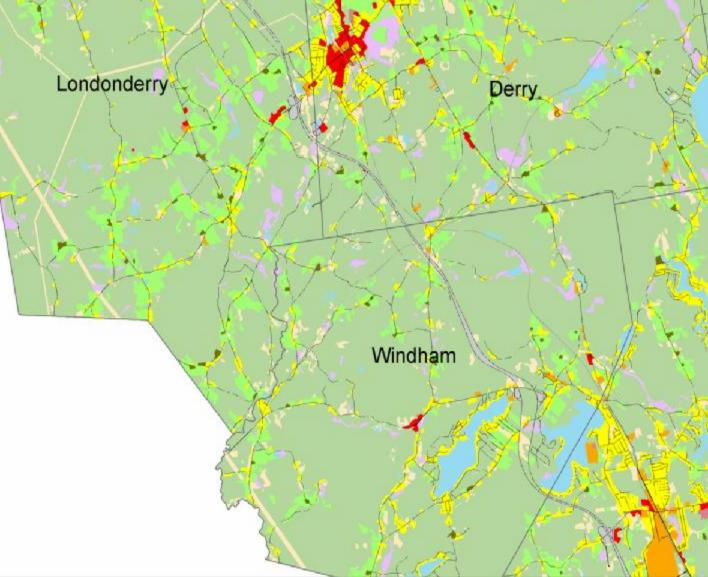
Tools and Resources

- Community Assessments
- Updated GIS Land Use Data
- Build-out Analysis
- NSN/Open Space Implementation Support
- Economic Development Inventory
- Connecting Land Use and Transportation

1962 Land Use Rockingham County

Urban Classes



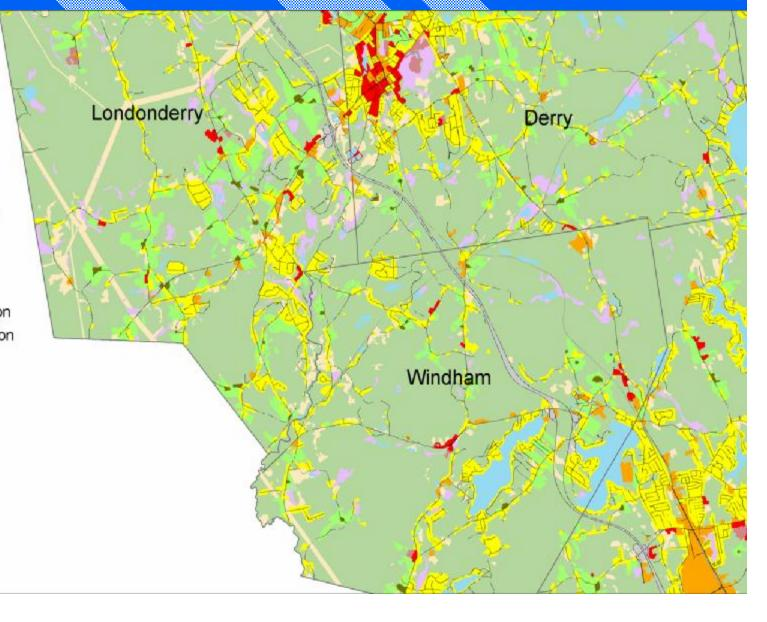


1974 Land Use Rockingham County

Urban Classes Residential Industrial/commercial Mixed urban Transportation/roads Railroads Auxilliary transportation Playing fields/recreation Agricultural Classes Active agriculture Farmsteads Natural Communities Forested Vater Open wetlands


Other

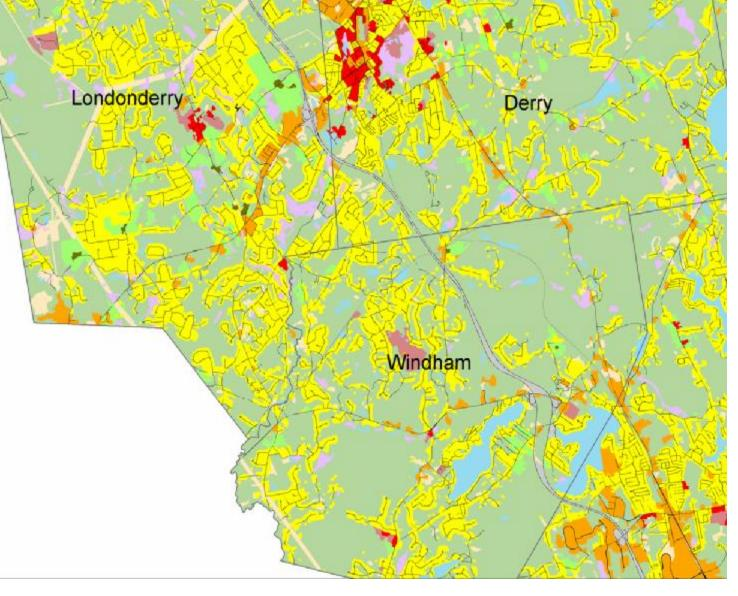
Idle/other open



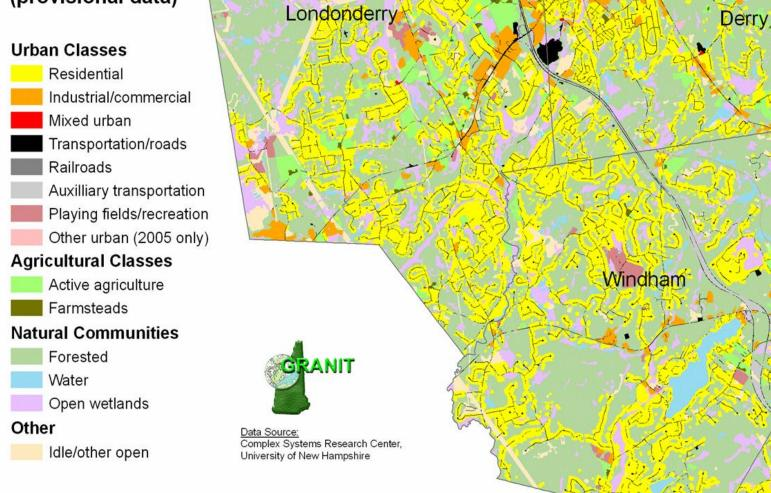
1998 Land Use Rockingham County

Urban Classes





2005 Land Use Rockingham County (provisional data)



Build Out Analysis

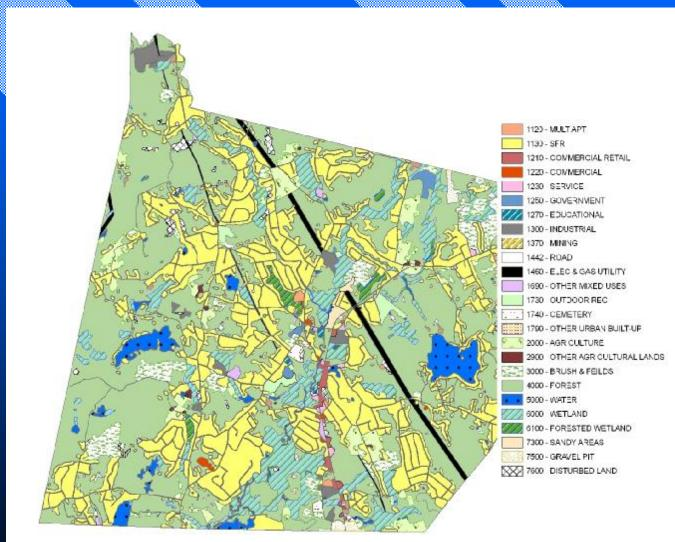
Let's Use Pelham as an example...



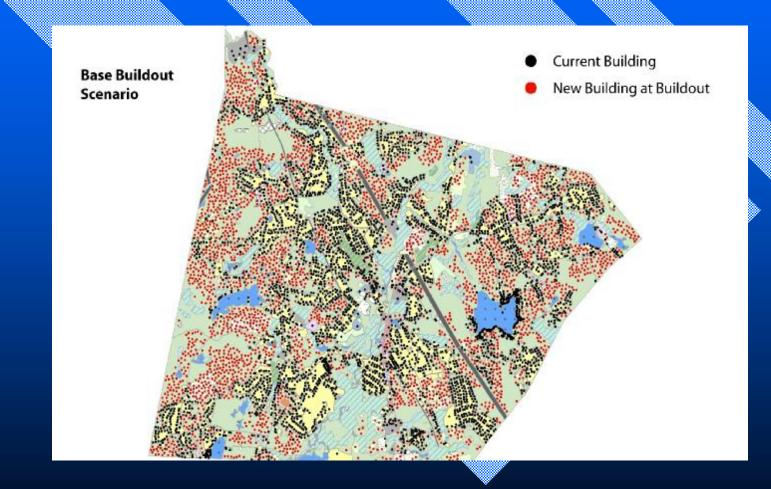
Detailed Land Use



Townwide Land Use



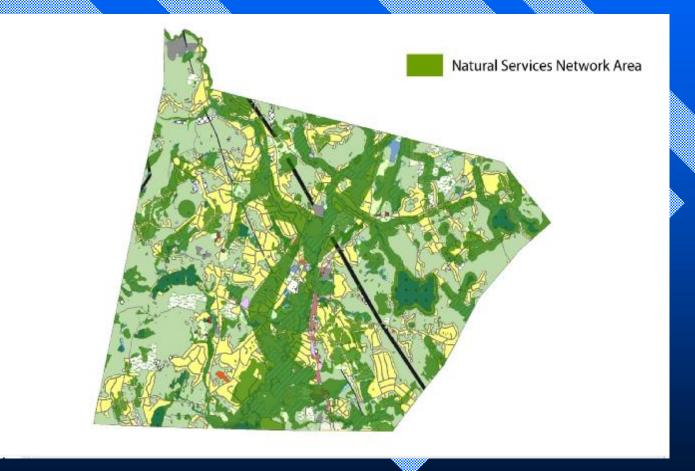
Townwide Base Buildout



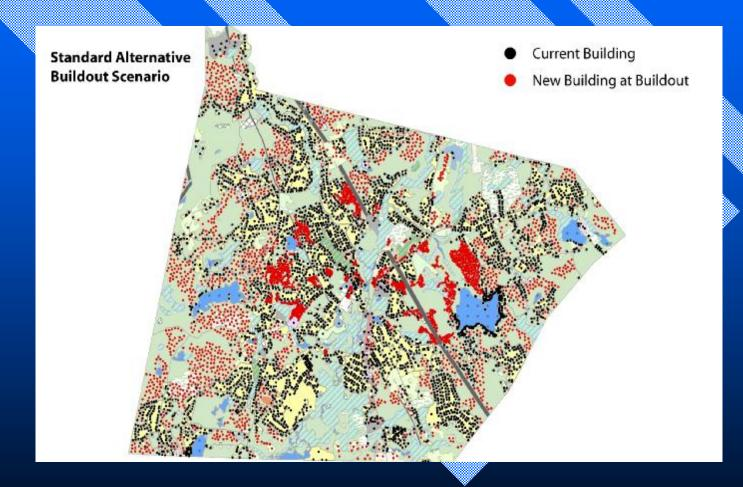
Detailed Base Buildout



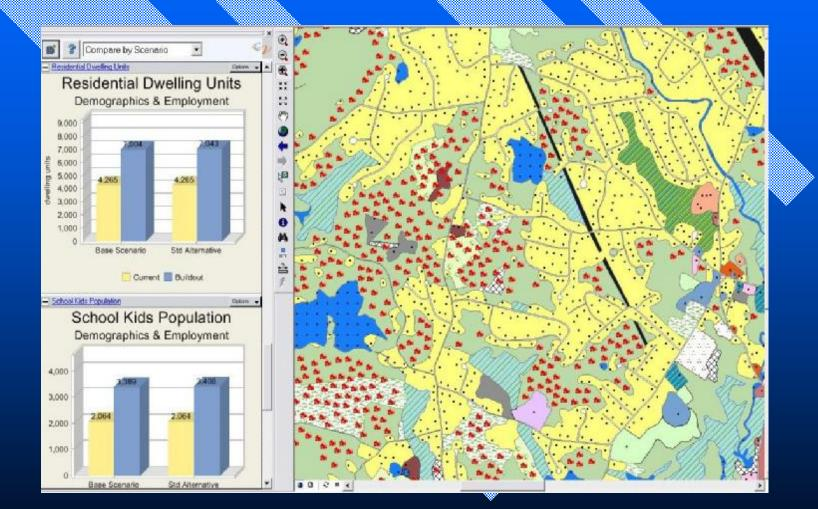
Natural Services Network



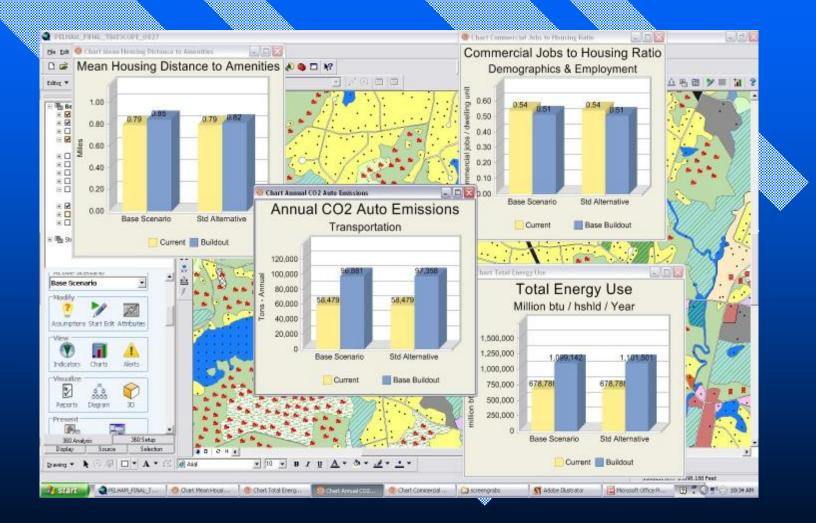
Standard Alternative Buildout Scenario



Indicators



More Indicators

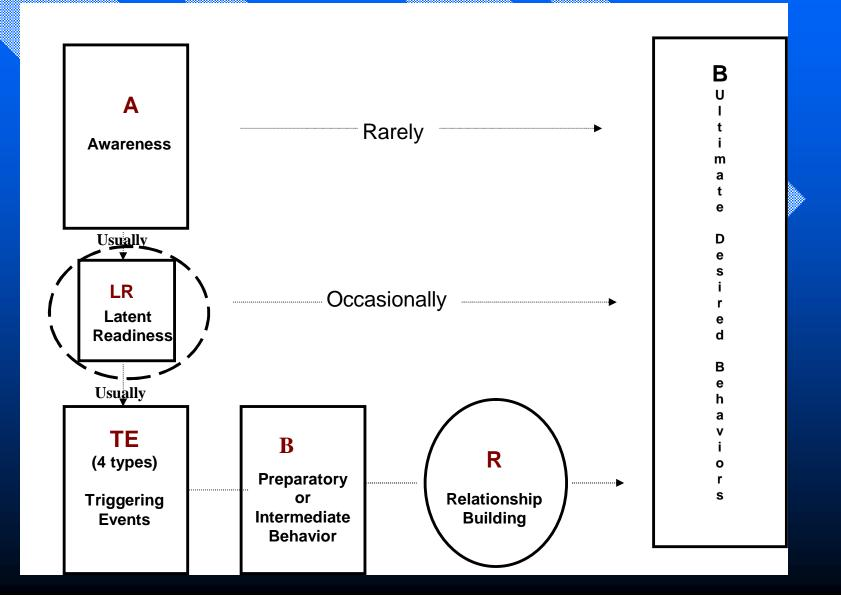


Building Public Support

n Behavioral Models, Opinion Leaders & Triggering Events

n "What's In The Way"

Behavioral Public Relations Model



CTAP Phase 2 Programs

n External Communications Plan Implementation n Innovative Local Government Training n Targeted Local Government Accounts n Local Open Space & Conservation Planning n Assistance in Support of Agricultural Resources n Enhanced GIS-based Information n Inclusionary Zoning Implementation n GIS Buildout Analysis and Alternatives

Conclusions

Questions?

Concerns?



Confusion?