Conservation and Transportation Colorado Pilot Workshop 2006

Tools and Approaches with CDOT Environmental Geodatabase and Data Initiative

Who and What: Intro Concepts: Kimberly Majerus, FHWA-Resource Center near Chgo

CDOT: Roland Wostl, CDOT, Env Progr Brch, Env Planning Section

Handout: other references and web sites (see folder)

Topics: Tools and Approaches

Factors for Decision-Making, Uses of Tools

Examples: Conservation with Transportation


 Colorado Example of Tools & Approaches: <u>Speaker:</u> Roland Wostl
 <u>Topic:</u> CDOT Environmental Geodatabase and Data Initiative



Integration?

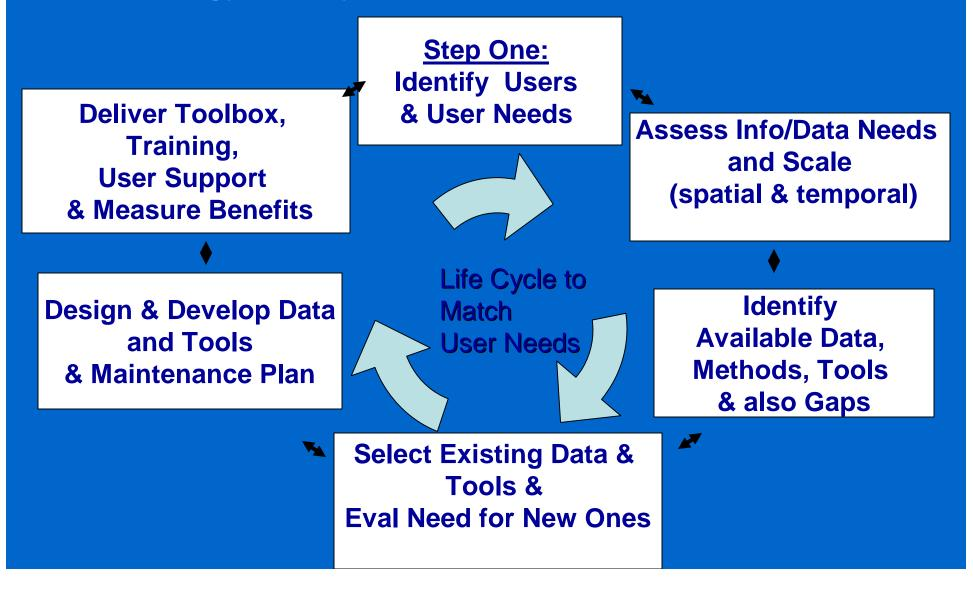
a wildlife example

Far Side cartoon by Larson





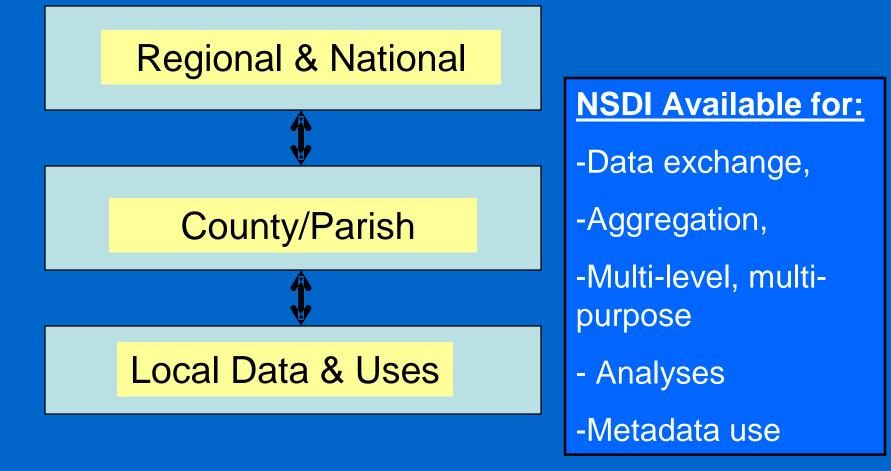
Technology Life Cycle to Match User Needs



Based on Information Needs – What Data is

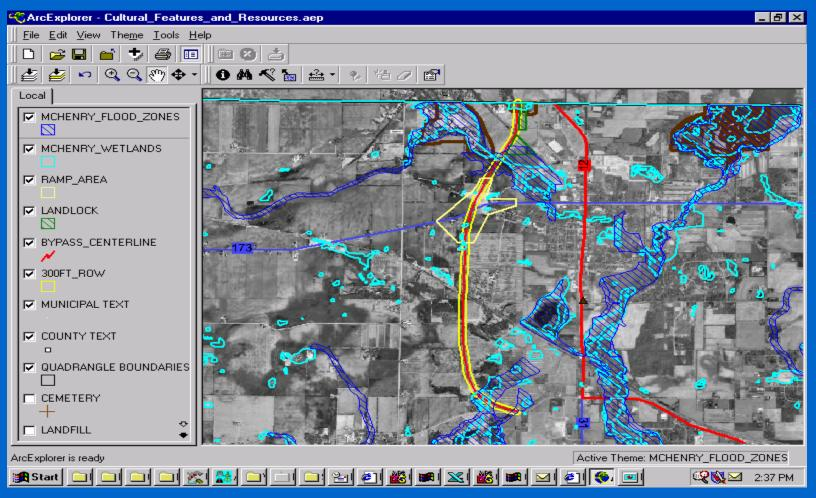
Already Available? National Spatial Data Infrastructure (NSDI)

Develop, Access, Use -Data at Various Levels



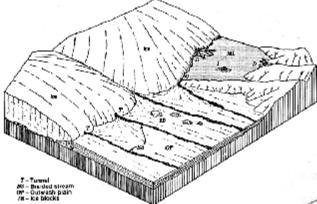
Illinois DOT example use of NSDI Free Environmental GIS Data on Web

Integrate Avail Data -NWI Wetlands, Hydric Soils, Floodplains, & Orthophotos



Information for Decisions: Natural Environment, Natural Foundation

IL- 10,000 yrs ago - Landforms



Weathering through time



Natural Environment

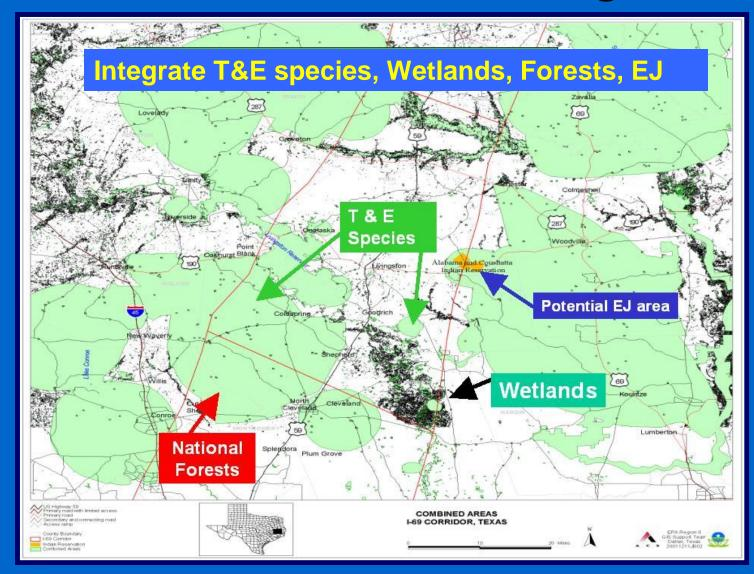
- Topography
 Slope
 Soils
 Parent Material & Geology
 Hydrology & Drainage
- •Vegetation (example, wetlands)

Existing: Oak Savanna

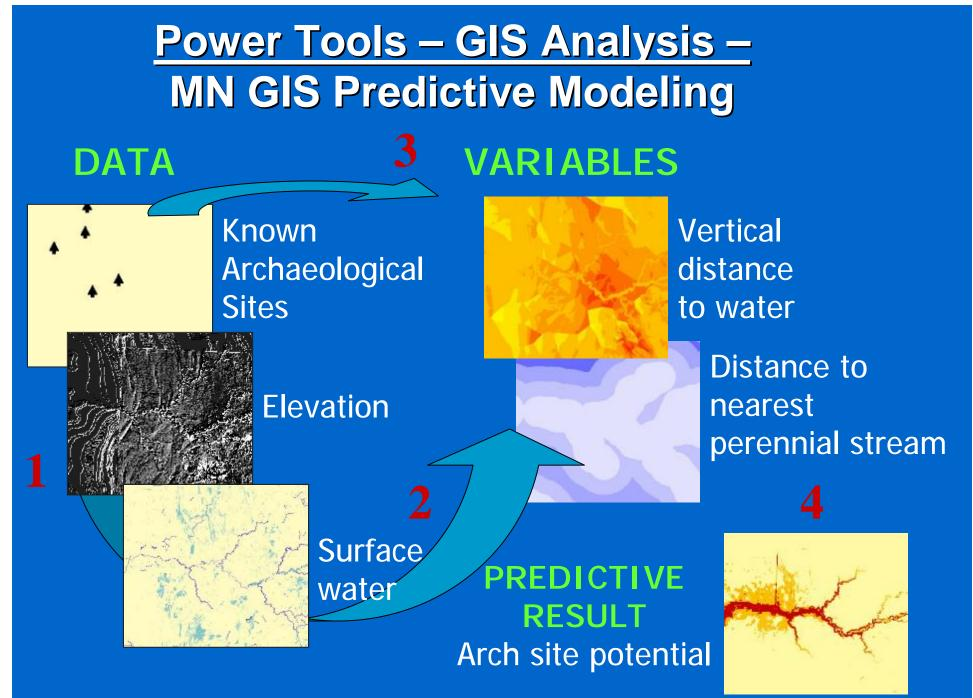




Texas GIS Environ Screening Tool

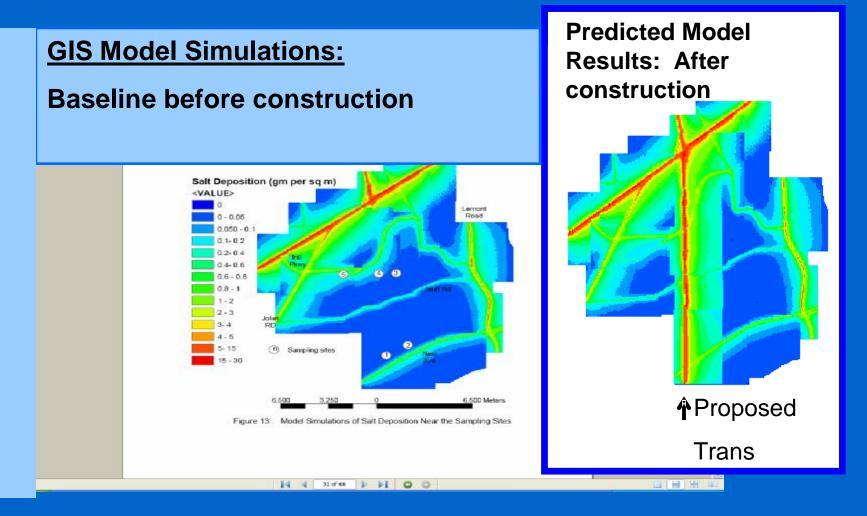


From US EPA's GISST animated demo



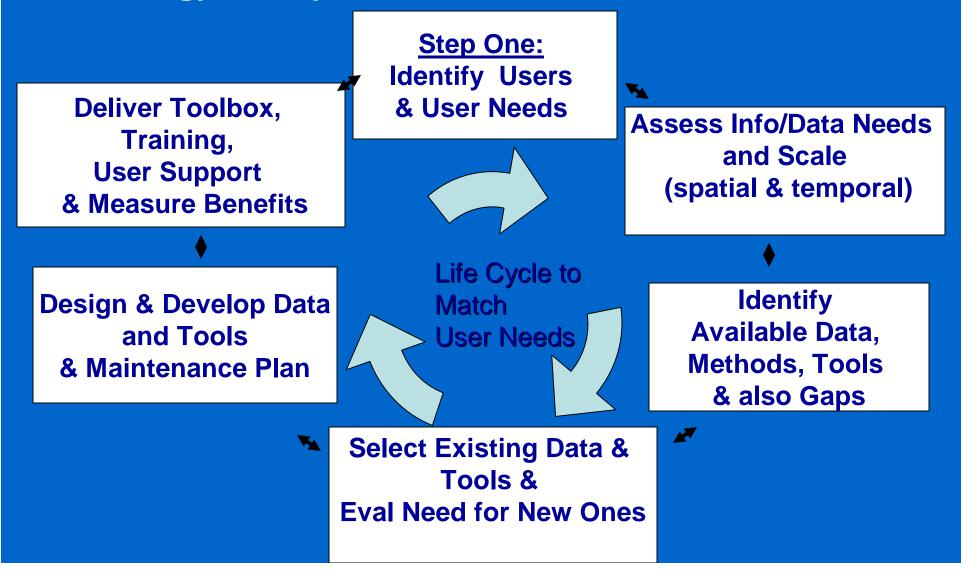
© Minnesota Department of Transportation, 2001

Power Tools: GIS Analysis IL GIS Simulation, Predictive Modeling for Impact Assessment, Mitigation, and Monitoring



Use & Integration of Tools – How do we get there?

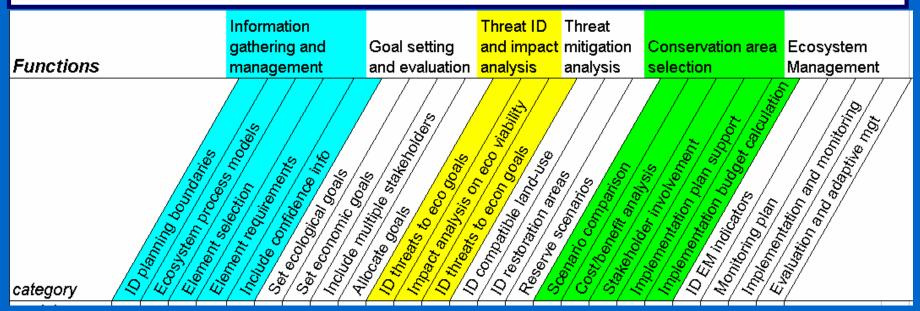
Technology Life Cycle to Match User Needs



Based on User Needs -

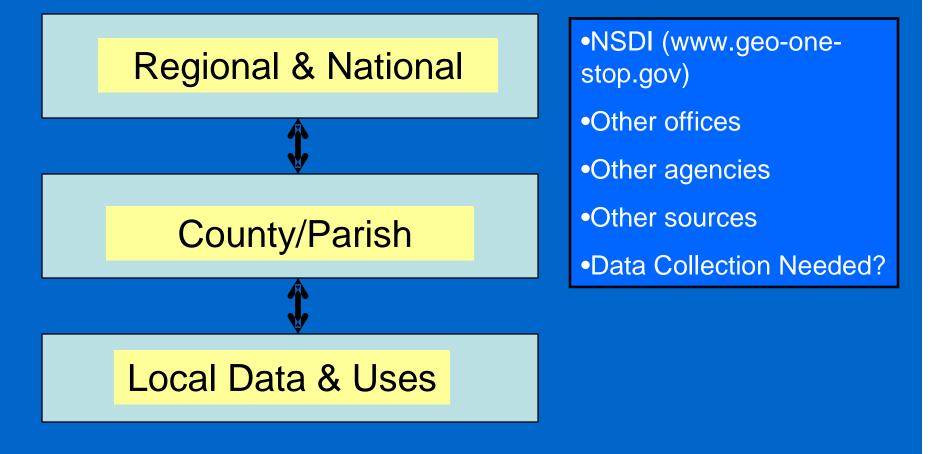
What tools are available? Identify Gaps?

Example: Framework for tool evaluation



By NatureServe/Packard Foundation 2004

For information needs & uses- for CO What info/data is available? Ways to make data avail/share?



NEXT – Colorado Highlight of Tools and Approaches

Roland Wostl, CDOT, Environ Programs Branch, Environ Planning Sections

Topic: CDOT Environmental Geodatabase and Data Initiative